




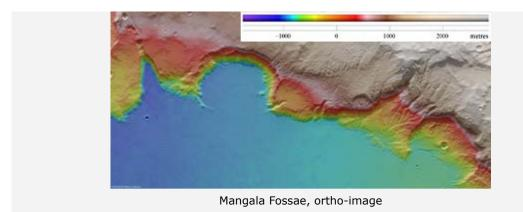
News Archive 2008

Lava deposits in Mangala Fossae

26 September 2008



Mangala Fossae, perspective view




The High Resolution Stereo Camera, operated by the German Aerospace Center (DLR), obtained images of the Mangala Fossae trough, a system of outflow channels on Mars that bears evidence of lava deposition and catastrophic floods.




Mangala Fossae lies at approximately 17° south and 213° east. The region is approximately 1000 km long, located south-west of the volcanic region Tharsis, where the highest known volcano in the Solar System, Olympus Mons, is located. The images were obtained on 21 March 2007.

The large outflow channels were most likely formed due to sudden flash floods during which large amounts of water were mobilised under ground. This may have been triggered by heat from magma that arose in the Mangala Fossae region, melting and discharging enormous amounts of frozen groundwater.



Mangala Fossae, nadir view



Mangala Fossae, perspective view

The images show a section of the southern end of Mangala Fossae, which may have been the catchment area of Mangala Valles.


The western part of the region is remarkably smooth and exhibits just a few small impact craters, larger craters being absent. Since the crater count relates directly to the age of the region (the more the number of craters, the older the uppermost layer of material), and only few small craters are seen

in the area, this indicates that the uppermost surface layer is young and that the basaltic lava was put in place relatively recently.

The lava flows most likely originated in the Tharsis Region located to the north-east of Mangala Fossae. Sharp edges of the 100-m thick lava blanket are visible in some places.


The flanks of two 30-km large impact craters were eroded during the floods and were later partially filled by lava. This indicates that the craters are older than the channel system and the lava blanket.

The upper-left of the image shows a number of funnel-shaped depressions lined up parallel to the slope inclination. These features most likely formed when the surface material collapsed into small cavities.

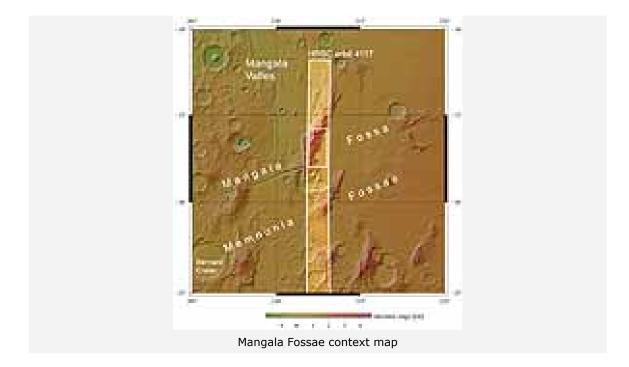


Nadir view of Mangala Fossae

The colour scenes have been derived from the three HRSC-colour channels and the nadir channel. The perspective views have been calculated from the digital terrain model derived from the stereo channels. The anaglyph image was calculated from the nadir channel and one stereo channel. The black and white high-resolution images were derived form the nadir channel which provides the highest detail of all.



A 3-D (anaglyph) image of Mangala Fossae.



The High Resolution Stereo Camera (HRSC) experiment on the ESA Mars Express Mission is led by the Principal Investigator (PI) Prof. Dr. Gerhard Neukum who also designed the camera technically. The science team of the experiment consists of 45 Co-Investigators from 32 institutions and 10 nations. The camera was developed at the German Aerospace Center (DLR) under the leadership of the PI G. Neukum and built in cooperation with industrial partners (EADS Astrium, Lewicki Microelectronic GmbH and Jena-Optronik GmbH). The experiment on Mars Express is operated by the DLR Institute of Planetary Research, through ESA/ESOC. The systematic processing of the HRSC image data is carried out at DLR. The scenes shown here were processed by the PI-group at the Institute for Geosciences of the Freie Universitaet Berlin in cooperation with the German Aerospace Center (DLR), Institute of Planetary Research, Berlin.

Contact

Henning Krause

German Aerospace Center Corporate Communications Tel: +49 2203 601-2502 Fax: +49 2203 601-3249 E-Mail: henning.krause@dlr.de

Prof.Dr. Ralf Jaumann

German Aerospace Center Institute of Planetary Research, Planetary Geology Tel: +49 30 67055-400 Fax: +49 30 67055-402 E-Mail: Ralf.Jaumann@dlr.de

Contact details for image and video enquiries as well as information regarding DLR's terms of use can be found on the DLR portal imprint.